# Appendix 2

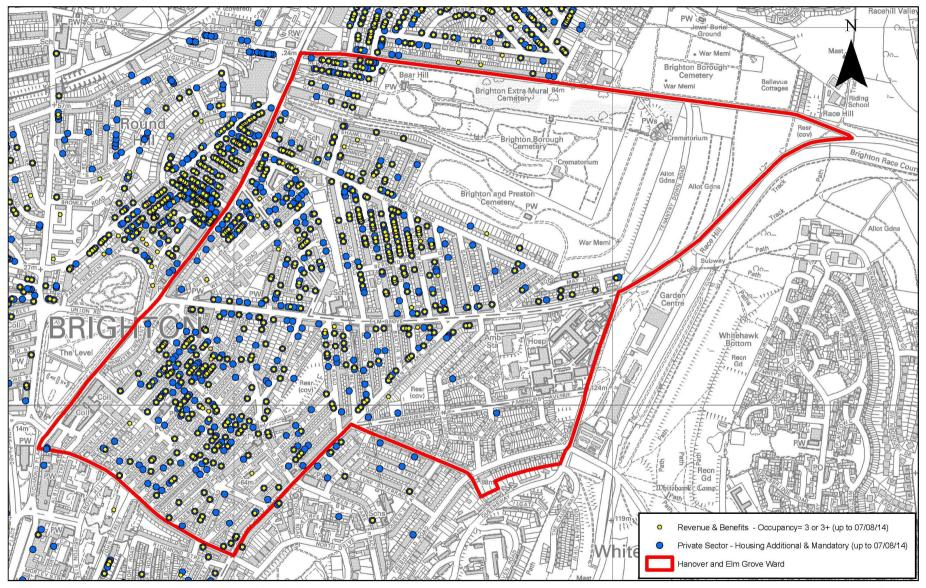
# HMO concentration Mapping - five Lewes Road wards including:

- Mapping all National and Additional HMOs currently subject to licensing (application received, draft licence or full licence issued);
- Revenue & Benefits data relating to occupancy of 3 or 3+ persons:
- 1. Hanover & Elm Grove Ward
- 2. Hollingdean & Stanmer Ward
- 3. Moulsecoomb & Bevendean Ward
- 4. Queens Park Ward
- 5. St Peter's & North Laine Ward

August 2014



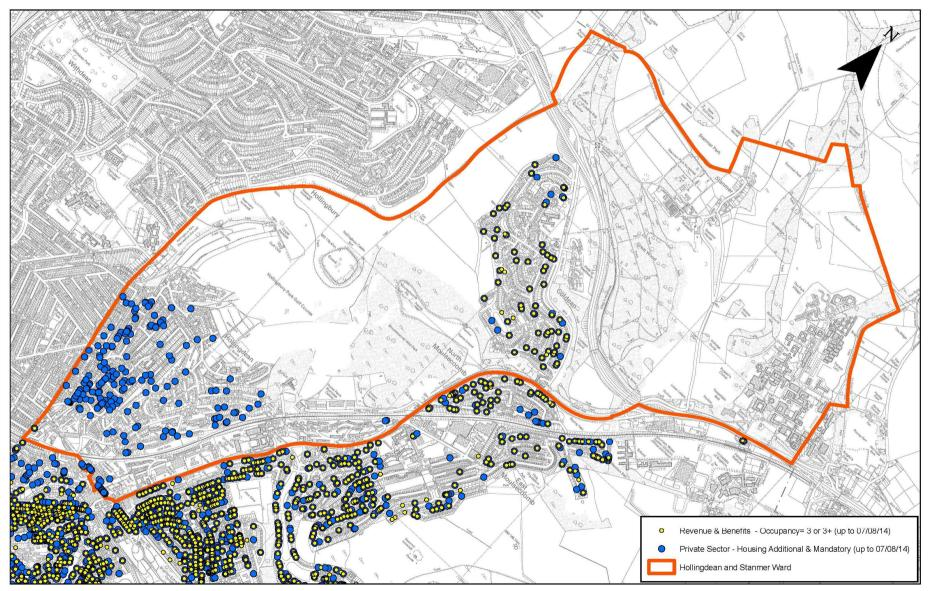
### Hanover & Elm Grove Ward



(c) Crown Copyright. All rights reserved. Licence: 100020999, Brighton & Hove City Council. 2014.

Scale: 1:6,000

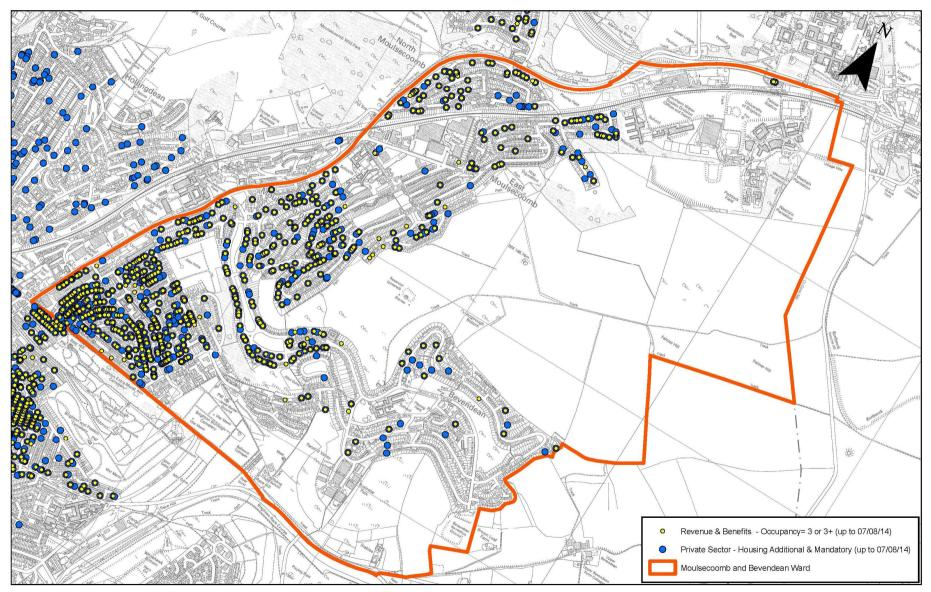
# Hollingdean & Stanmer Ward



(c) Crown Copyright. All rights reserved. Licence: 100020999, Brighton & Hove City Council. 2014.

Scale: 1:13,500

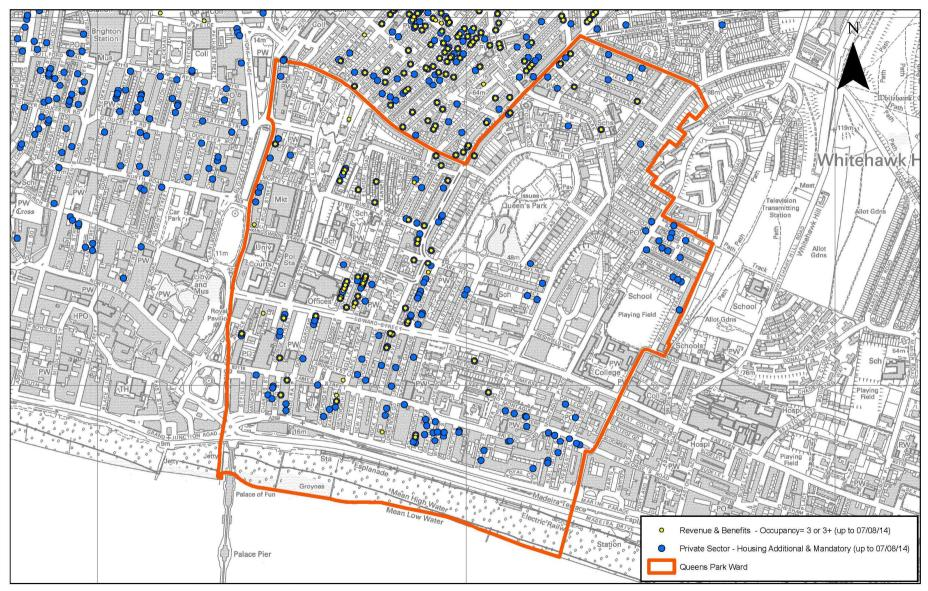
## Moulsecoomb & Bevendean Ward



(c) Crown Copyright. All rights reserved. Licence: 100020999, Brighton & Hove City Council. 2014.

Scale: 1:11,000

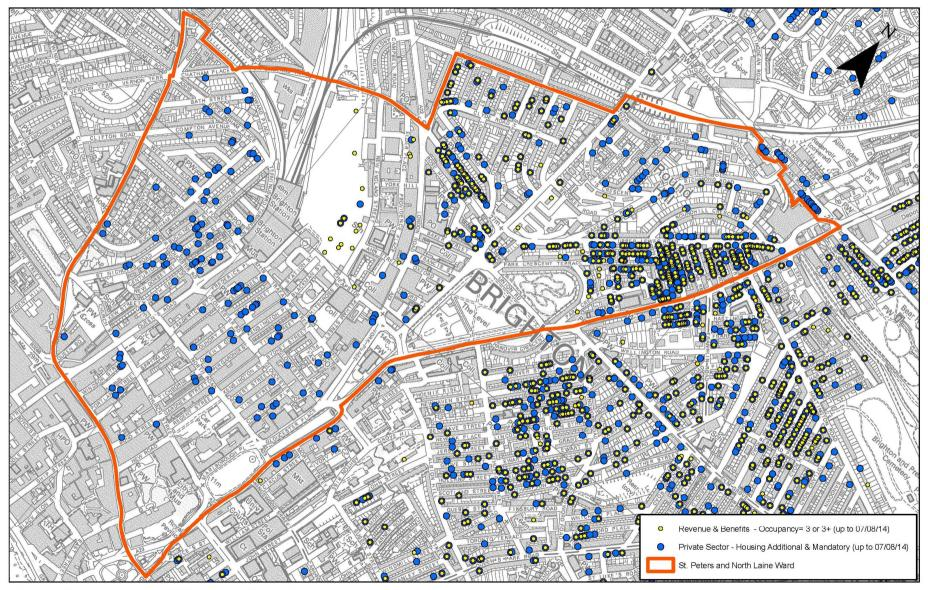
#### **Queens Park Ward**



(c) Crown Copyright. All rights reserved. Licence: 100020999, Brighton & Hove City Council. 2014.

Scale: 1:6,155

#### St Peter's & North Laine Ward



(c) Crown Copyright. All rights reserved. Licence: 100020999, Brighton & Hove City Council. 2014.

Scale: 1:6,000